Ankeny, IA 50021

Request: Approval of a Conditional Use Permit for an Agri-tourism use of a flower farm with public access for flower cutting and on-farm education.

Subject Property / Surrounding Land Uses:

The subject property is located at the northeast corner of the intersection of NE 38th Street and NE 142nd Avenue, being approximately one (1) mile northwest of the corporate limits of the City of Elkhart. The site is approximately 17.95 acres in size, and is legally described as the west 20 acres of the south ½ of the southwest ¼, Section 16 of Township 81 North, Range 23 West of the 5th P.M. (Elkhart Township). The subject property is zoned "AG" Agricultural District, is currently used in row crop production, and contains no development or structures. Surrounding properties are primarily dedicated to agricultural row crop production and agriculturally zoned, with a few rural residences on large acreages. Land to the south, east and west is zoned agricultural, including one (1) single-family residence adjacent to the east on an approximately 13.58-acre parcel. Land directly adjacent to the north is zoned "ER" Estate Residential District, including one (1) single-family residence on an approximately 7.08-acre parcel. See *Attachment A* for a vicinity map of the subject property and surrounding area.

Application

The applicants propose to establish a cut-flower farm at the subject property, to be known as Rooted Resplendence Farm. Produced flowers and vegetation will be sold to the public and wholesale off-property. The applicants also intend to construct their future single-family residence and accessory barn on the property. For the purposes of this request, their proposed business model includes public access to the property for flower cutting and on-farm education sessions. Specifically, their application states they intend to offer "U-Cut" opportunities for the public. Through online sales, the public will purchase a ticket for a limited number of spots, on specific days, to visit the farm and cut their own flowers. These sessions would be limited generally to a 4-hour window, 2-3 times per week. Each session would also be limited to approximately 20 tickets. These events would typically be held during the prime harvesting season of June through October. The applicants also intend to offer up to 1 educational session per week, to be held outdoors in the southwestern portion of the property near a proposed parking area accessed via NE 142nd Avenue. They are requesting this Conditional Use Permit in order to allow public access to the property for these proposed activities. See *Attachment B* for a copy of the submitted application and preliminary site plan.

The Polk County Zoning Ordinance, *Article 4: Use Regulations, Division 2 Table of Uses, Table 4.1* permits Agri-tourism uses within the "AG" Agricultural District upon the granting of a Conditional Use Permit by the Polk County Board of Adjustment. The use category of Agri-tourism allows limited commercial uses when they are accessory to an agricultural use on the same property. Examples include pumpkin patches, wineries, flower farms, corn mazes, and similar uses. Staff has determined this request fits within the Agri-tourism category, specifically the proposed public

access for flower cutting and on-farm education sessions, and would be permitted subject to Conditional Use Permit approval by the Board of Adjustment and any conditions.

Public Testimony

Staff mailed out a total of eight (8) notices regarding this request, including the date and time of the public hearing, to surrounding property owners within the 500-foot notification boundary. To-date staff has received one (1) response in support, and one (1) response in opposition, of the request.

Natural Resources / Environmental

The site topography contains gradual changes in elevation, but is relatively flat within the middle portion of the site with an elevation of approximately 970 feet. There is a high point of approximately 980 feet at the southwest corner and a low elevation of approximately 950 in the far northwest corner approaching a natural drainageway in this area that continues onto the adjacent property to the north. The property contains no areas of mapped floodplain or other environmental hazards or features. The site is entirely dedicated to row crop production at present and contains no woodlands or trees, except a very small number in the far northwest corner of the site near the beginning of the drainageway previously mentioned.

Roads / Utilities

The property is located at the northeast corner of NE 38th Street and NE 142nd Avenue, having approximately 1,275 feet (½ mile) of frontage to the west onto NE 38th Street and approximately 600 feet of frontage to the south along NE 142nd Avenue. Both are two-lane local roadways maintained by Polk County, however NE 38th Street is paved and NE 142nd Avenue is gravel. The application proposes a new entrance onto NE 142nd Avenue in the southwest corner of the property to provide access to a seasonal grass parking area to support the proposed flower picking and educational sessions open to the public. Polk County Engineering staff has commented that a minimum of 150 feet of clearance from the intersection with NE 38th Street is needed for the proposed NE 142nd Avenue access. The applicant's preliminary site plan also identifies a future access onto NE 38th Street in the northern portion of the property for the planned single-family residence.

Public water is available from Des Moines Water Works. Available mapping indicates there is a four-inch (4") water main adjacent to the property along both NE 38th Street and NE 142nd Avenue. There is no public sanitary sewer available to the property, therefore wastewater needs shall be provided via a private septic system. The future single-family residence will be required to be served by the available public water and a private wastewater treatment system. The proposed use of seasonal flower picking and educational sessions open to the public may be served by portable restrooms and handwashing stations in compliance with Polk County Environmental Health and Building Code regulations.

<u>Analysis</u>

The Board of Adjustment in reviewing an application for a Conditional Use permit shall consider the proposal in terms of the following:

Existing zoning and land use in the vicinity of the uses.
 Surrounding properties are primarily zoned agricultural and utilized in agricultural row crop

production. There are two (2) adjacent single-family residences to the north and east, being located on large parcels. The applicants propose to convert the subject property to a flower production farm, including a future single-family residence, as well as seasonal public activities at the site to promote the flower farm.

2. Planned and proposed public and private development, which may be adversely affected by the proposed use.

There are no major public or private developments planned in the area.

3. Whether and to what extent the proposed use, at the particular location for which it is suggested, is necessary or desirable to provide a development which is in the interest of the public convenience or which will contribute to the general welfare of the area or Polk County.

The proposed flower farm, including seasonal public activities and education, would contribute to value-added agriculture and education thereof within Polk County. The proposed use(s) would align with the rural character of this area.

4. Whether and to what extent all steps possible have been taken by the developer to minimize any adverse effects of the proposed use on the immediate vicinity and on the public health, safety and welfare in general.

If approved, the applicants will be required to comply with all conditions of approval, including an approved site plan, compliance with local regulations and limitations on the types of public activities and times of operation.

Findings

The application shall be denied if the Board of Adjustment finds any of the following:

- a. The application and record fail to establish compliance with the standard made applicable to the proposed development by the provision of this Ordinance.
 - The use is permitted within the "AG" Agricultural District upon approval of a Conditional Use Permit by the Board of Adjustment. Upon staff's review, the proposal complies with the standards set forth in the Ordinance for Agri-tourism uses, subject to the recommended conditions of approval and final approval by the Board of Adjustment.
- The proposed use, developed in the proposed manner, and at the proposed location, would be inconsistent with the standards pursuant to the provisions of this Ordinance.
 The proposed use is consistent with the Ordinance, subject to approval of this Conditional Use Permit and compliance with the conditions of approval.
- c. The adverse impacts on the overall public health, safety and welfare are not balanced by the public or private benefits of the proposal. The Board of Adjustment shall include in this balance, any proposals of the applicant and any conditions that it might impose on the development, pursuant to the provisions of this Ordinance, to ameliorate problems associated with the development.

See recommended conditions of approval at the end of this report.

In addition, no application for a Conditional Use Permit shall be approved unless the Board of Adjustment specifically finds the proposed conditional use appropriate in the location for which it is proposed. This finding shall be based on the following criteria:

- A. The proposed use is not in harmony with the general purpose, goals, objectives, and standards of the following:
 - **1. Polk County Comprehensive Plan:** The application is consistent with the goals and policies of the 2050 Polk County Comprehensive Plan.
 - **2. Polk County Zoning Ordinance:** The application is consistent with the Polk County Zoning Ordinance for allowable Agri-tourism uses, subject to approval of a Conditional Use Permit by the Board of Adjustment.
 - 3. Other plan, program, map, or ordinance adopted, or under consideration pursuant to official notice, by the County: None.
- B. The proposed location of the use is not consistent with policies or provisions of the following:
 - **1. Comprehensive Plan:** The proposed use is consistent with the goals and policies of the 2050 Polk County Comprehensive Plan.
 - **2. Polk County Zoning Ordinance:** Agri-tourism uses are permitted within the "AG" Agricultural District, subject to approval of a Conditional Use Permit by the Board of Adjustment.
 - 3. Other plan, program, map, or ordinance adopted, or under consideration pursuant to official notice, by the County: None.
- C. The proposed use at the proposed location results in a substantial or undue adverse effect on any of the following either as they now exist or as they may in the future be developed as a result of the implementation of provisions and policies of the Comprehensive Plan, this Ordinance, or any other plan, program, map, or ordinance adopted, or under consideration pursuant to official notice, by the County or other governmental agency having jurisdiction to guide growth and development:
 - **1. Adjacent property:** The proposed use is compatible with adjacent properties and the rural character of the surrounding area.
 - 2. Character of the neighborhood: The surrounding area is primarily agricultural in nature with a few residences in close proximity. Limited impacts to adjacent residences are anticipated given the nature of the use, being agricultural, seasonal, and with limited activities open to the public. Furthermore, staff's recommended conditions of approval (see end of this report) clearly define permitted and non-permitted public activities and additional requirements to ensure limited impacts upon adjacent properties and the general public.

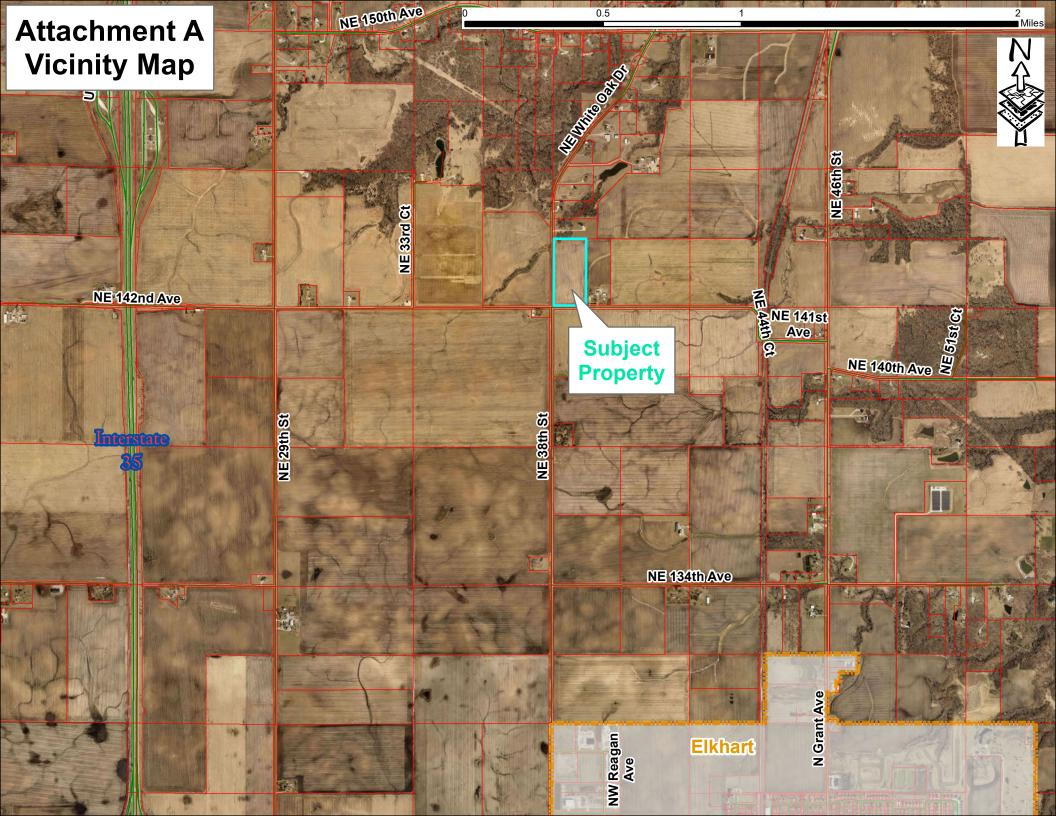
- **3. Traffic conditions:** The proposed Agri-tourism activities open to the public are anticipated to be by-appointment only and limited to small groups of approximately 20 people. Temporary parking will be available via a proposed entrance and parking area just east of the intersection of NE 38th Street and NE 142nd Avenue. Polk County Engineering staff has reviewed this request and had no concerns with proposed traffic impacts.
- **4. Parking:** There is adequate room to provide temporary parking onsite. A new entrance will be required along NE 142nd Avenue for this purpose, otherwise no additional improvements are anticipated.
- **5. Public improvements:** No impact upon future public improvements is anticipated.
- **Public sites or rights-of-way:** No impact upon public sites is anticipated. Minimal impact upon adjacent rights-of-way is anticipated to accommodate a new entrance for temporary, seasonal parking. The public right-of-way is adequate to handle this impact.
- 7. Other matters affecting the public health, safety, and general welfare: None.
- D. The proposed use in the proposed area is not adequately served by or imposes an undue burden on any of the following.
 - **1. Public improvements:** Adequate for proposed use.
 - **2. Public facilities:** Adequate for proposed use.
 - **3. Public utilities:** Adequate for proposed use.
 - **4. Public services:** Adequate for proposed use.

Recommendation

Staff recommends approval of the Conditional Use Permit for an Agri-tourism use of a flower farm with public access for flower cutting and on-farm education, subject to the following conditions:

- 1. This Conditional Use Permit is valid only for the Agri-tourism use of a flower farm, to include public access to the property for flower picking and educational sessions. Such sessions shall be limited to no more than three (3) times per week between the months of May to November, and restricted to the hours of 6am to 10pm.
- 2. Under the definition and intent of the Agri-tourism use category within the Polk County Zoning Ordinance, the primary agricultural use of the property as a flower farm must be established and remain continually operational. If this agricultural use ceases for any reason, then the associated Agri-tourism uses (public access for flower picking and

- educational sessions) would no longer be permitted, and this Conditional Use Permit would be considered null and void.
- 3. No public access is permitted to any future buildings or structures on the property.
- 4. Special Events are specifically prohibited, including weddings, parties, concerts, or similar large gatherings/events. The seasonal flower picking and educational sessions approved by this permit are not considered Special Events.
- 5. No live music, amplified sound, or exterior lighting is permitted.
- 6. This Conditional Use Permit is valid only for the subject property and only for the applicants and property owners (Jennifer & David Nelson). This approval is not transferrable to a different property owner, without first obtaining approval of a new or revised Conditional Use Permit.
- 7. Any significant changes to the proposed Agri-tourism operations, including but not limited to, expanded months, days and/or hours of operation, addition of Special Events, public access to future buildings, etc., first requires a re-hearing and amendment of this Conditional Use Permit.
- 8. Public access to the property for flower picking and educational sessions shall comply with all applicable Polk County Building Code and Environmental Health regulations. Specifically, applicants shall provide a handicapped accessible portable restroom and handwashing station onsite during all activities/sessions open to the public.
- 9. The use is permitted one (1) freestanding sign, not to exceed 32 square feet in area and ten (10) feet in height. The sign may not be internally or externally illuminated. Prior to installation, a Sign Permit shall be obtained from Polk County Public Works.
- 10. Applicants shall gain approval of a Minor Site Plan from Polk County Public Works prior to beginning operations.
- 11. Applicants shall submit an Entrance Permit Application to Polk County Public Works and have the public access entrance approved/inspected by Polk County prior to beginning operations.



Conditional Use Permit Application

Conditional Uses are those uses which may have a special impact or uniqueness demanding closer scrutiny and analysis to the site and the surrounding environment. When such a use is proposed, a review and report by Planning Division staff of the location, design, configuration, and impact will be conducted, comparing the proposed use to fixed standards and presented to the Board of Adjustment for action at a public hearing. Notices of the request are mailed to all property owners located within 500 feet of the subject property.



Please complete the entire application, submit with fee and review the standards on page 3.

To: Polk County Board of Adjust	ment		
The undersigned Petitioners reque Conditional Use Permit for the following Agri-tourism for a U-Cut flower farm where the public will contain the public will be public will contain the public will be public will contain the public will be	g use: (Describe briefly	the nature of the use.)	a
Subject Property Address:			
Subject Property District and Parcel	Number: 210/00212	2-000-000	_
4. Subject Property Legal Description W 20 A S 1/2 SW 1/4 LESS 2.051 A RD SEC 16-81-23			(time stamp) Official Use Only
5. Filing Fee: - \$457.00			
6. Applicant(s) Information:			
David Nelson	Gi le	0	
Applicant (Print Name)	Signature		Date
Owner		dave@rootedrespl	endencefarm.com
Interest in Property (owner, renter, per	spective buyer, etc.)	Email	
2734 NE 96th PL, Ankeny, I	A 50021	515-304-9	9470
Address, City, State and Zip		Phone	Fax
7. Applicant(s) Representative: If the appeal is going to be represented	d by someone other than	n the applicant please pr	ovide that information below.
Applicant Representative (Print Name)	Firm or Busin	ess Name	
Address, City, State and Zip			
Email		Phone	Fax
8. Property Owner Consent: The application must be signed by a property. The application may also be s authority to sign for a property owner.	signed by the Registered	Agent for a corporation o	r other person with similar legal
David Nelson	(,)	y A	sustre 11/30/2023
(Print Name)	Signature		Date
Jennifer Nelson	January.	Miller trust	11/30/23
(Print Name)	Signature	146	Date

Please provide a written description providing specific detail and reasons for the proposed Conditional Use F	ermit. (attach i
necessary)	
See Attached	
	- C-11

- 10. Required Information: (must be included prior to making submittal)
 - A. Complete Application including the detailed description of requested Conditional Use Permit, including specific information about the request.
 - B. Submit six (6) copies of a fully dimensioned, to scale site plan meeting site plan requirements, as required.
 - 1. Provide additional information as required by Zoning Ordinance specific to the use requested.
 - 2. Submit a reduced size, 11"X17" site plan that is legible that can be reproduced.

A completed application with required information and filing fee must be submitted. Incomplete submittals will not be processed and will be returned to the Applicant.

Return forms to: Polk County Public Works, Planning & Development Division 5885 NE 14th Street Des Moines, IA 50313

Phone (515) 286-3705 - Fax (515) 286-3437 - email: PublicWorks@polkcountyiowa.gov

Forms available online http://www.polkcountyjowa.gov/PublicWorks/ BOA Calendar Calendar

	OFFICIAL USE ONLY	
Received by	Docket Number	
Application deadline	Date Received	0
BOA meeting date	BOA Approved	Y/N

Written Description:

The property owners, David and Jennifer Nelson, are establishing Rooted Resplendence Farm, a cutflower farm, on 18 acres of land currently zoned Agricultural District (AG). These fields will produce flowers and other vegetation to be sold to public and wholesale markets off farm. The owners wish to be granted a conditional use permit for agri-tourism.

Approximately 80% of cut-flowers sold in the US are imported. To reduce the reliance on imports, the cut flower industry is encouraging awareness and education of the public on the benefits of domestic flower production by local growers. To further these efforts, Rooted Resplendence Farm believes on-farm education and events will promote the environmental, economic and social benefits of local flower production.

The owners plan to offer "U-Cut" opportunities for the public. Through online sales, the public will purchase a ticket for a limited number of spots, on specific days, to visit the farm and cut their own flowers. These sessions would be limited generally to a 4-hour window, 2-3 times per week. Each session would be limited to approximately 20 tickets. These events would typically be during the prime harvesting season of June through October.

The owners plan to offer up to 1 educational session per week. This activity would be held outdoors in the fields near the parking area.

There is an existing field entrance on NE 142nd Ave. which is a gravel road. We propose moving this entrance approximately 100' to the east to provide on-field visitor parking. This entrance would then be 135' from the pavement of NE White Oak Drive (NE 38th St.)

The owners will be living on the farm and desire to maintain the rural farm character of the area. Any impact from noise or traffic is expected to be minimal and will not change the rural, agricultural characteristics of the area. The adjacent property owners have been contacted to discuss the planned usage and have provided positive feedback.

MINOR SITE PLAN FOR

ROOTED RESPLENDENCE FARM

GEO PARCEL 8123-16-351-001 NE CORNER OF NE 38TH STREET & NE 142ND AVENUE CITY OF ELKHART, POLK COUNTY, IOWA

OWNER / DEVELOPER

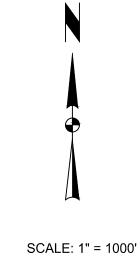
ENGINEER

SNYER & ASSOCIATES, INC 2727 SW SNYDER BLVD ANKENY, IA 50023 CONTACT: JUSTIN F. STROM, P.E. PHONE: 319-330-0303 JSTROM@SNYDER-ASSOCIATES.COM


Sheet List Table

PROJECT LOCATION

C100 TITLE SHEET C101 PROJECT INFORMATION C200 SITE LAYOUT



VICINITY MAP



SNYDER & ASSOCIATES

C

NDE

ROO

Project No: 123.1405.01 Sheet C100

I FGFND

LEGEND		
FEATURES Section Corner 1/2" Rebar, Cap # 11579	FOUND •	SET Δ ο
(Unless Otherwise Noted) ROW Marker ROW Rail Control Point Bench Mark Platted Distance Measured Bearing & Distance Recorded As Deed Distance Calculated Distance Minimum Protection Elevation Centerline Section Line 1/4 Section Line	©CP P M R D C MPE	五
Easement Line FEATURES	EXISTING	PROPOSED
Spot Elevation Contour Elevation	X 1225.25	X 1225.25

Spot Elevation	X 1225.25	X 1225.25
Contour Elevation	~ ~~~~~~~~~~~~~~~~~~~~~~~~~~~~~~~~~~~~	
Fence (Barbed, Field, Hog)	X	
Fence (Chain Link) Fence (Wood)		
Fence (Silt)		
Tree Line		$\begin{pmatrix} A & A & A \end{pmatrix}$
Tree Stump	2	
1100 Ctamp		\bigcirc
Deciduous Tree \\ Shrub		. 0 0
Coniferous Tree \\ Shrub	MMM ()	(+)(+)(+)(+)(+)(+)(+)(+)(+)(+)(+)(+)(+)(
Communication	C(*)	c
Overhead Communication	—— OC(*) —— ——	oc
Fiber Optic	—— FO(*) —— ——	———F0———
Underground Electric	—— E(*) —— ——	—— E ——
Overhead Electric	—— OE(*) —— ——	—— OE——
Gas Main with Size	G(*)	——— G ———
High Pressure Gas Main with Si		——— HPG ———
Water Main with Size	W(*)	—— w ———

—— S(*) —— ——

— DUCT(*) — —

(*) Denotes the survey quality service level for utilities

Sanitary Sewer with Size

Test Hole Location for SUE w/ID

Duct Bank

Sanitary Manhole		0
Storm Sewer with Size		
Storm Manhole	\oslash	\oslash
Single Storm Sewer Intake		
Double Storm Sewer Intake		ııılııı III
Fire Hydrant	Q	
Fire Hydrant on Building	₹	Ŕ
Water Main Valve	\bowtie	×
Water Service Valve	\otimes	8
Well	W	W
Utility Pole	=	
Guy Anchor	<u> </u>	Τ
Utility Pole with Light	0	0~
Utility Pole with Transformer		-
Street Light	<u>-</u> ≪-	□ -<
Yard Light	Ø	X
Electric Box	EB	EB
Electric Transformer	Ē	Ē
Traffic Sign	0	•
Communication Pedestal	C	C
Communication Manhole	©	©
Communication Handhole	C	C
Fiber Optic Manhole	<u> </u>	⊚
Fiber Optic Handhole	FO	FO
Gas Valve	−− ⊳G⊲	ÞG∢
Gas Manhole	©	©
Gas Apparatus	G	G
Fence Post or Guard Post	•	•
Underground Storage Tank	(UST)	
Above Ground Storage Tank	(AST)	
Sign		•
Satellite Dish	Q	Q
Mailbox	•	<u> </u>
Sprinkler Head	+	+
-piiiiiioi	1	•

UTILITY QUALITY SERVICE LEVELS

QUALITY LEVELS OF UTILITIES ARE SHOWN IN THE PARENTHESES WITH THE UTILITY TYPE AND WHEN APPLICABLE, SIZE. THE QUALITY LEVELS ARE BASED ON THE CI /

QUALITY LEVEL (D) INFORMATION IS DERIVED FROM EXISTING UTILITY RECORDS OR ORAL RECOLLECTIONS.

QUALITY LEVEL (C) INFORMATION IS OBTAINED BY SURVEYING AND PLOTTING VISIBLE ABOVE-GROUND UTILITY FEATURES AND USING PROFESSIONAL JUDGMENT IN CORRELATING THIS INFORMATION WITH

QUALITY D INFORMATION. QUALITY LEVEL (B) INFORMATION IS OBTAINED THROUGH THE APPLICATION OF APPROPRIATE SURFACE GEOPHYSICAL METHODS TO DETERMINE THE EXISTENCE AND APPROXIMATE HORIZONTAL POSITION OF SUBSURFACE UTILITIES. QUALITY LEVEL (A) IS HORIZONTAL AND VERTICAL POSITION OF UNDERGROUND UTILITIES OBTAINED BY ACTUAL EXPOSURE OR VERIFICATION OF PREVIOUSLY EXPOSED SUBSURFACE UTILITIES, AS WELL AS THE TYPE, SIZE, CONDITION, MATERIAL, AND OTHER CHARACTERISTICS.

UTILITY WARNING

Irrigation Control Valve

THE UTILITIES SHOWN HAVE BEEN LOCATED FROM FIELD SURVEY INFORMATION AND/OR RECORDS OBTAINED. THE SURVEYOR MAKES NO GUARANTEE THAT THE UTILITIES OR SUBSURFACE FEATURES SHOWN COMPRISE ALL SUCH ITEMS IN THE AREA, EITHER IN SERVICE OR ABANDONED. THE SURVEYOR FURTHER DOES NOT WARRANT THAT THE UTILITIES OR SUBSURFACE FEATURES SHOWN ARE IN THE EXACT LOCATION INDICATED EXCEPT WHERE NOTED AS QUALITY LEVEL A.

GENERAL NOTES

DOCUMENTS.

- NOTIFY UTILITY PROVIDERS PRIOR TO BEGINNING ANY CONSTRUCTION ACTIVITIES AND COORDINATE WITH UTILITY PROVIDERS AS NECESSARY DURING CONSTRUCTION. CONTRACTOR IS RESPONSIBLE FOR DETERMINING EXISTENCE, EXACT LOCATION, AND DEPTH OF ALL UTILITIES. PROTECT ALL UTILITY LINES AND STRUCTURES NOT SHOWN FOR REMOVAL OR MODIFICATION. ANY DAMAGES TO UTILITY ITEMS NOT SHOWN FOR REMOVAL OR MODIFICATION SHALL BE REPAIRED TO THE UTILITY OWNER'S SPECIFICATIONS AT THE CONTRACTOR'S EXPENSE.
- CONSTRUCTION OF ALL STREET AND UTILITY IMPROVEMENTS SHALL CONFORM TO THE URBAN STANDARD SPECIFICATIONS FOR PUBLIC IMPROVEMENTS AND THE SOILS REPORTS PREPARED BY OTHERS.
- 3. LENGTH OF UTILITIES SHOWN ON PLANS ARE DIMENSIONED FROM CENTERLINE OF STRUCTURE TO CENTERLINE OF STRUCTURE.
- 4. ALL TRAFFIC CONTROL SHALL BE PROVIDED IN ACCORDANCE WITH REQUIREMENTS SET FORTH IN THE MANUAL ON UNIFORM TRAFFIC CONTROL DEVICES (MUTCD). WHEN CONSTRUCTION ACTIVITIES OBSTRUCT PORTIONS OF THE ROADWAY, FLAGGERS SHALL BE PROVIDED. FLAGGERS SHALL CONFORM TO THE MUTCD IN APPEARANCE, EQUIPMENT AND ACTIONS.
- 5. NOTIFY OWNER AND POLK COUNTY PUBLIC WORKS AT LEAST 48 HOURS PRIOR TO BEGINNING WORK.
- 6. CONSTRUCT MANHOLES AND APPURTENANCES AS WORK PROGRESSES. BACKFILL WITH SUITABLE MATERIAL AND COMPACT TO 95% MAXIMUM
- IN THE EVENT OF A DISCREPANCY BETWEEN THE QUANTITY ESTIMATES AND THE DETAILED PLANS, THE DETAILED PLANS SHALL GOVERN.
- ALL FIELD TILES ENCOUNTERED DURING CONSTRUCTION SHALL BE RECONNECTED AND NOTED ACCORDINGLY ON THE AS-BUILT
- DIMENSIONS, BUILDING LOCATION, UTILITIES AND GRADING OF THIS SITE ARE BASED ON AVAILABLE INFORMATION AT THE TIME OF DESIGN. DEVIATIONS MAY BE NECESSARY IN THE FIELD. ANY SUCH CHANGES OR CONFLICTS BETWEEN THIS PLAN AND FIELD CONDITIONS ARE TO BE REPORTED TO THE ARCHITECT/ENGINEER PRIOR TO STARTING CONSTRUCTION. THE CONTRACTOR SHALL BE RESPONSIBLE FOR LAYOUT VERIFICATION OF ALL SITE IMPROVEMENTS PRIOR TO
- 10. CONTRACTOR TO LOAD AND TRANSPORT ALL MATERIALS CONSIDERED TO BE UNDESIRABLE TO BE INCORPORATED INTO THE PROJECT TO AN APPROVED OFF-SITE WASTE SITE.
- 11. CONTRACTOR TO STRIP AND STOCKPILE TOPSOIL FROM ALL AREAS TO BE CUT OR FILLED. RESPREAD TO MINIMUM 6" DEPTH TO FINISH
- 12. ALL PROPOSED CONTOURS AND SPOT ELEVATIONS SHOWN ARE FINISHED GRADES AND/OR TOP OF PAVING SLAB (GUTTER), UNLESS
- 13. THE CONTRACTOR IS RESPONSIBLE FOR CLEANING DIRT AND DEBRIS FROM NEIGHBORING STREETS, DRIVEWAYS, AND SIDEWALKS CAUSED BY CONSTRUCTION ACTIVITIES IN A TIMELY MANNER.
- 14. THE ADJUSTMENT OF ANY EXISTING UTILITY APPURTENANCES TO FINAL GRADE IS CONSIDERED INCIDENTAL TO THE SITE WORK.
- 15. THE CONTRACTOR SHALL BE RESPONSIBLE FOR INSTALLING EROSION CONTROL MEASURES AS NECESSARY. CONTRACTOR SHALL ALSO BE RESPONSIBLE FOR MAINTAINING ANY EXISTING EROSION CONTROL MEASURES ON SITE AT THE TIME OF CONSTRUCTION. GRADING AND SOIL EROSION CONTROL CODE REQUIREMENTS SHALL BE MET BY CONTRACTOR. A GRADING PERMIT IS REQUIRED FOR THIS PROJECT
- 16. CONTRACTOR TO COORDINATE NATURAL GAS, ELECTRICAL, TELEPHONE AND ANY OTHER FRANCHISE UTILITY SERVICES WITH UTILITY SERVICE PROVIDER, POLK COUNTY, AND THE OWNER PRIOR TO CONSTRUCTION
- 17. CONTRACTOR TO VERIFY ALL UTILITY CROSSINGS AND MAINTAIN MINIMUM 18" VERTICAL AND HORIZONTAL CLEARANCE BETWEEN UTILITIES. CONTRACTOR TO COORDINATE UTILITY ROUTING TO BUILDING AND VERIFY CONNECTION LOCATIONS AND INVERTS PRIOR TO CONSTRUCTION.

NOTES

FIELD SURVEY WAS NOT CONDUCTED DURING THIS PROJECT. GIS AERIAL, LIDAR, AND GIS PARCEL MAPS USED FOR THE BACKGROUND OF THIS MINOR SITE PLAN.

PROPERTY DESCRIPTION

W 20 A S ½ SW ¼ LESS 2.051 A RD SEC 16-81-23

PROPERTY ADDRESS

GEO PARCEL 8123-16-351-001

NE CORNER OF NE 38TH ST AND NE 142ND ACE

GENERAL USE

AGRI-TOURISM, FLOWER AND VEGETATION FARM

ZONING

AG - AGRICULTURAL DISTRICT

BULK REGULATIONS

FRONT YARD SETBACK REAR YARD SETBACK =15' SIDE YARD SETBACK =15' BUILDING SPACING MAXIMUM HEIGHT =135'

PARKING REQUIREMENTS

TOTAL REQUIRED TOTAL PROVIDED =26

BASE CALCULATIONS

1-800-292-8989 | 🕮

POLLUTION PREVENTION NOTES

- A. POLLUTION PREVENTION AND EROSION PROTECTION 1. CODE COMPLIANCE: THE CONTRACTOR IS RESPONSIBLE FOR COMPLIANCE WITH ALL POTENTIAL POLLUTION AND SOIL EROSION CONTROL REQUIREMENTS OF THE IOWA CODE, THE IOWA DEPARTMENT OF NATURAL RESOURCES (IDNR) NPDES PERMIT, THE U.S. CLEAN WATER ACT AND ANY LOCAL ORDINANCES. THE CONTRACTOR SHALL TAKE ALL NECESSARY STEPS TO PROTECT AGAINST EROSION AND POLLUTION FROM THIS PROJECT SITE AND ALL OFF-SITE BORROW OR DEPOSIT AREAS DURING PERFORMANCE OR AS A RESULT OF PERFORMANCE
- 2. DAMAGE CLAIMS: THE CONTRACTOR WILL HOLD THE OWNER AND ARCHITECT / ENGINEER HARMLESS FROM ANY AND ALL CLAIMS OF ANY TYPE WHATSOEVER RESULTING FROM DAMAGES TO ADJOINING PUBLIC OR PRIVATE PROPERTY, INCLUDING REASONABLE ATTORNEY FEES INCURRED TO OWNER. FURTHER, IF THE CONTRACTOR FAILS TO TAKE NECESSARY STEPS TO PROMPTLY REMOVE EARTH SEDIMENTATION OR DEBRIS WHICH COMES ONTO ADJOINING PUBLIC OR PRIVATE PROPERTY, THE OWNER MAY, BUT NEED NOT, REMOVE SUCH ITEMS AND DEDUCT THE COST THEREOF FROM AMOUNTS DUE TO THE CONTRACTOR.

B. STORM WATER DISCHARGE PERMIT

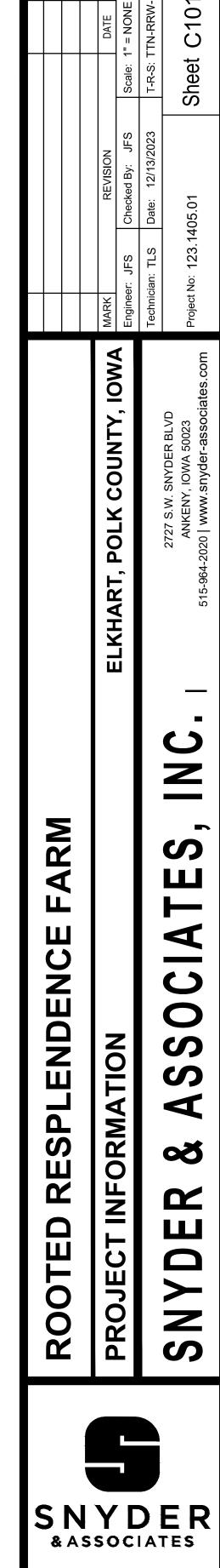
- 1. THIS PROJECT DOES NOT REQUIRE COVERAGE UNDER THE NPDES GENERAL PERMIT NO. 2 FOR STORM WATER DISCHARGES ASSOCIATED WITH CONSTRUCTION ACTIVITIES FROM THE IDNR, AS REQUIRED BY THE ENVIRONMENTAL PROTECTION AGENCY (EPA). THE GENERAL CONTRACTOR AND ALL SUBCONTRACTORS ARE RESPONSIBLE FOR COMPLIANCE WITH AND FULFILLMENT OF ALL REQUIREMENTS OF THE NPDES GENERAL PERMIT NO. 2 AS SPECIFIED IN THE CONTRACT DOCUMENTS.
- 2. ALL DOCUMENTS RELATED TO THE STORM WATER DISCHARGE PERMIT, INCLUDING, BUT NOT LIMITED TO, THE NOTICE OF INTENT, PROOF OF PUBLICATIONS, DISCHARGE AUTHORIZATION LETTER, CURRENT SWPPP, SITE INSPECTION LOG, AND OTHER ITEMS, SHALL BE KEPT ON SITE AT ALL TIMES AND MUST BE PRESENTED TO ANY JURISDICTIONAL AGENCIES UPON REQUEST. FAILURE TO COMPLY WITH THE NPDES PERMIT REQUIREMENTS IS A VIOLATION OF THE CLEAN WATER ACT AND THE CODE OF IOWA.
- 3. A "NOTICE OF DISCONTINUATION" MUST BE FILED WITH THE IDNR UPON FINAL STABILIZATION OF THE DISTURBED SITE AND REMOVAL OF ALL TEMPORARY EROSION CONTROL MEASURES. ALL PLANS, INSPECTION REPORTS, AND OTHER DOCUMENTS MUST BE RETAINED FOR A PERIOD OF THREE YEARS AFTER PROJECT COMPLETION. THE CONTRACTOR SHALL RETAIN A RECORD COPY AND PROVIDE THE ORIGINAL DOCUMENTS TO THE OWNER UPON PROJECT ACCEPTANCE AND/OR SUBMITTAL OF THE NOTICE OF DISCONTINUATION.

C. POLLUTION PREVENTION PLAN

- 1. THE STORM WATER POLLUTION PREVENTION PLAN (SWPPP) IS A SEPARATE DOCUMENT IN ADDITION TO THESE PLAN DRAWINGS. THE CONTRACTOR SHOULD REFER TO THE SWPPP FOR ADDITIONAL REQUIREMENTS AND MODIFICATIONS TO THE POLLUTION PREVENTION PLAN MADE DURING CONSTRUCTION.
- 2. THE SWPPP ILLUSTRATES GENERAL MEASURES AND BEST MANAGEMENT PRACTICES (BMP) FOR COMPLIANCE WITH THE PROJECT'S NPDES PERMIT COVERAGE. ALL BMP'S AND EROSION CONTROL MEASURES REQUIRED AS A RESULT OF CONSTRUCTION ACTIVITIES ARE THE RESPONSIBILITY OF THE CONTRACTOR TO IDENTIFY, NOTE AND IMPLEMENT. ADDITIONAL BMP'S FROM THOSE SHOWN ON THE PLAN MAY BE REQUIRED.
- 3. THE SWPPP AND SITE MAP SHOULD BE EXPEDITIOUSLY REVISED TO REFLECT CONSTRUCTION PROGRESS AND CHANGES AT THE PROJECT SITE.
- 4. THE CONTRACTOR IS RESPONSIBLE FOR COMPLIANCE WITH ALL REQUIREMENTS OF THE GENERAL PERMIT AND SWPPP, INCLUDING, BUT NOT LIMITED TO, THE FOLLOWING BMP'S UNLESS INFEASIBLE OR NOT APPLICABLE:

a. UTILIZE OUTLET STRUCTURES THAT WITHDRAW WATER FROM THE SURFACE

- WHEN DISCHARGING FROM BASINS, PROVIDE AND MAINTAIN NATURAL BUFFERS AROUND SURFACE WATERS, DIRECT STORM WATER TO VEGETATED AREAS TO INCREASE SEDIMENT REMOVAL AND MAXIMIZE STORM WATER INFILTRATION, AND MINIMIZE SOIL COMPACTION.
- b. INSTALL PERIMETER AND FINAL SEDIMENT CONTROL MEASURES SUCH AS SILT BARRIERS, DITCH CHECKS, DIVERSION BERMS, OR SEDIMENTATION BASINS DOWNSTREAM OF SOIL DISTURBING ACTIVITIES PRIOR TO SITE CLEARING AND GRADING OPERATIONS.
- c. PRESERVE EXISTING VEGETATION IN AREAS NOT NEEDED FOR CONSTRUCTION AND LIMIT TO A MINIMUM THE TOTAL AREA DISTURBED BY CONSTRUCTION OPERATIONS AT ANY TIME.
- d. MAINTAIN ALL TEMPORARY AND PERMANENT EROSION CONTROL MEASURES IN WORKING ORDER, INCLUDING CLEANING, REPAIRING, REPLACEMENT, AND SEDIMENT REMOVAL THROUGHOUT THE PERMIT PERIOD. CLEAN OR REPLACE SILT CONTROL DEVICES WHEN THE MEASURES HAVE LOST 50% OF THEIR ORIGINAL CAPACITY.
- e. INSPECT THE PROJECT AREA AND CONTROL DEVICES (BY QUALIFIED PERSONNEL ASSIGNED BY THE CONTRACTOR) EVERY SEVEN CALENDAR DAYS. RECORD THE FINDINGS OF THESE INSPECTIONS AND ANY RESULTING ACTIONS IN THE SWPPP WITH A COPY SUBMITTED WEEKLY TO THE OWNER OR ENGINEER DURING CONSTRUCTION. REVISE THE SWPPP AND IMPLEMENT ANY RECOMMENDED MEASURES WITHIN 7 DAYS.
- f. PREVENT ACCUMULATION OF EARTH AND DEBRIS FROM CONSTRUCTION ACTIVITIES ON ADJOINING PUBLIC OR PRIVATE PROPERTIES. INCLUDING STREETS, DRIVEWAYS, SIDEWALKS, DRAINAGEWAYS, OR UNDERGROUND SEWERS. REMOVE ANY ACCUMULATION OF EARTH OR DEBRIS IMMEDIATELY AND TAKE REMEDIAL ACTIONS FOR FUTURE PREVENTION.
- g. INSTALL NECESSARY CONTROL MEASURES SUCH AS SILT BARRIERS, EROSION CONTROL MATS, MULCH, DITCH CHECKS OR RIPRAP AS SOON AS AREAS REACH THEIR FINAL GRADES AND AS CONSTRUCTION OPERATIONS PROGRESS TO ENSURE CONTINUOUS RUNOFF CONTROL. PROVIDE INLET AND OUTLET CONTROL MEASURES AS SOON AS STORM SEWERS ARE INSTALLED.
- h. RESPREAD A MINIMUM OF 6 INCHES OF TOPSOIL (INCLUDING TOPSOIL FOUND IN SOD) ON ALL DISTURBED AREAS, EXCEPT WHERE PAVEMENT, BUILDINGS OR OTHER IMPROVEMENTS ARE LOCATED.
- i. STABILIZE UNDEVELOPED, DISTURBED AREAS WITH MULCH, TEMPORARY SEED MIX, PERMANENT SEED MIX, SOD, OR PAVEMENT IMMEDIATELY AS SOON AS POSSIBLE UPON COMPLETION OR DELAY OF GRADING OPERATIONS. INITIATE STABILIZATION MEASURES IMMEDIATELY AFTER CONSTRUCTION ACTIVITY IS FINALLY COMPLETED OR TEMPORARILY CEASED ON ANY PORTION OF THE SITE AND WHICH WILL NOT RESUME FOR A PERIOD EXCEEDING 14 CALENDAR DAYS.
- COORDINATE LOCATIONS OF STAGING AREAS WITH THE OWNER AND RECORD IN THE SWPPP. UNLESS NOTED OTHERWISE, STAGING AREAS SHOULD CONTAIN THE FOLLOWING: JOB TRAILERS, FUELING / VEHICLE MAINTENANCE AREA. TEMPORARY SANITARY FACILITIES, MATERIALS STORAGE, AND CONCRETE WASHOUT FACILITY. CONTROL RUNOFF FROM STAGING AREAS WITH DIVERSION BERMS AND/OR SILT BARRIERS AND DIRECT TO A SEDIMENT BASIN OR OTHER CONTROL DEVICE WHERE POSSIBLE. CONCRETE WASHOUT MUST BE CONTAINED ONSITE.
- k. REMOVE ALL TEMPORARY EROSION CONTROL MEASURES AND SITE WASTE PRIOR TO FILING OF THE "NOTICE OF DISCONTINUATION".



Project No: 123.1405.01

Sheet C101

